





# D3.4 Workshop II Report and Material

IASON: Fostering sustainability and uptake of research results through networking activities in Black Sea & Mediterranean areas



Project title	Fostering sustainability and uptake of research results through Networking activities in Black Sea & Mediterranean areas
Call identifier	FP-ENV-2013-one-stage
Project acronym	IASON
Starting date	2013.06.01
End date	2015.05.30
Funding scheme	Coordination & Support Action Coordination (or networking) actions
Contract no.	603534
Deliverable no.	D3.4
Document name	IASON_D34.pdf
Deliverable name	Workshop II Report and Material
Work Package	3
Nature <sup>1</sup>	R
Dissemination <sup>2</sup>	PU
Editor	Mamuka Gvilava
Authors	Yaniss Guigoz, Pierre Lacroix, Dorian Gorgan, Teodor Stefanut, Victor Bacu, Kostas Smagas, Abderrahmane Touzani, Anas Emran
Contributors	Petros Patias, Charalampos Georgiadis, Boris Antic
Date	2014-12-04

\_

<sup>&</sup>lt;sup>1</sup> **R** = Report, **P** = Prototype, **D** = Demonstrator, **O** = Other

<sup>&</sup>lt;sup>2</sup> **PU** = Public

**PP** = Restricted to other programme participants (including the Commission Services),

**RE** = Restricted to a group specified by the consortium (including the Commission Services),

**CO** = Confidential, only for members of the consortium (including the Commission Services)



#### **IASON CONSORTIUM**



Aristotle University of Thessaloniki (AUTH) Greece



Univerzitet u Novom Sadu (UNS) Serbia



HCP International (HCP) The Netherlands



Instituto Superiore per la Protezione e la Ricerca Ambientale (ISPRA) Italy



Centre Regional Africain des Sciences et Technologie de l' Espace en Langue Francaise, affilié à l'ONU (CRASTE-LF) Morocco



Ekinoks Surveying Software Engineering Ltd (EKINOKS) Turkey



Technical University of Cluj-Napoca (UTC) Romania



National Research Council of Italy (CNR-IIA) Italy



University of Geneva (UNIGE) Switzerland



Geolmaging (GEO) Cyprus



International Centre on Environmental Monitoring (CIMA) Italy Albanian Branch



University of Split (UNIST) Croatia





Coastal Protection Agency (APAL) Tunisia



#### **ABBREVIATIONS**

Term	Explanation	
BG, GE, RO, UA, TR	Bulgaria, Georgia, Romania, Ukraine, Turkey	
GR. NL. US	Greece, The Netherlands, United States	
BSC	Black Sea Commission	
BSC-PS	Black Sea Commission Permanent Secretariat	
BSC-OS	Black Sea Catchment Observation System	
BSD	International Black Sea Day	
BRTA	Burgas Regional Tourist Association, Bulgaria	
BSU	Batumi Shota Rustaveli State University	
CSW	Catalog Service for the Web	
EO	Earth Observations	
GEO	Group on Earth Observations	
GEOSS	Global Earth Observation System of Systems	
GeoGraphic	GIS and RS Consulting Center 'GeoGraphic'	
gSWAT	SWAT Hydrological model over the Grid and HPC infrastructure	
HPC	High Performance Computation	
ILMM-BSE	Integrated Land-use Management Modelling of Black Sea Estuaries	
ISO	International Organization for Standardization	
KML	Keyhole Markup Language	
MoE	Ministry of Environment & Natural Resources Protection of Georgia	
NEA	National Environmental Agency of Georgia, MoE	
NKU	Namık Kemal University, Tekirdağ, Turkey	
OGC	Open Geospatial Consortium	
PNF	Permanent Networking Facility	
PvWPS	Service Web in Python	
RS	Remote Sensing	
SDI	Spatial Data Infrastructure	
SLD	Styled Layer Descriptor	
SWAT	Soil & Water Assessment Tool (freely available hydrological model)	
UNIGE	University of Geneva	
UTCN	Technical University of Cluj-Napoca	
WCS	Web Coverage Service	
WFS	Web Feature Service	
WMS	Web Mapping Service	
WPS	Web Processing Service	
FP7	Seventh Research Framework Programme	
R&I	Research and Innovation	



# **CONTENTS**

IA	SON Consortium	3
Αb	breviations	4
Co	ontents	5
Та	ble of Figures	6
Ex	ecutive Summary	7
Ex	ecutive Summary	7
1.	Planning of the Workshop	8
	1.1 Aim of the Workshop II	8
	1.2 Decisions Taken at Previous Meetings	. 10
2.	Announcement of the Workshop II	. 11
	2.1 Workshop Website	. 11
	2.2 Official Programme and Flyer of the Workshop	. 13
	2.3 Project Newsletter	. 14
	2.4 Press conference & Media Coverage	. 15
3.	Implementation of the Workshop	. 16
	3.1 Participants	. 16
	3.2 Workshop Program	. 16
	3.2.1 Practical Workshops	. 16
	3.2.2 Black Sea Catchment Observations, Modelling, Management Workshop	. 19
	3.3 Photos, Presentations, and Recordings	. 23
4.	Conclusions	. 27
5.	Acknowledgements	. 28
Ar	nex I – Address of BSC PS	. 29
Ar	nex II – Address of BSC Member from Georgia	. 30
Ar	nex III – Participant List	. 33



# **TABLE OF FIGURES**

Figure 1 Website Workshop II announcement in the news section	12
Figure 2 Dedicated Workshop II announcement page at the IASON website	12
Figure 3 Workshop announcement at ILMM-BSE website (http://e-BlackSea.com)	13
Figure 4 Workshop programme/flyer (left) and announcement via CENN (right)	13
Figure 5 Announcement of the Workshop II in IASON's 3 <sup>rd</sup> e-Newsletter	14
Figure 6 Screenshots of the workshop coverage through local TV channels	15
Figure 7 Workshop photos	27



#### **EXECUTIVE SUMMARY**

The document describes in details all phases of design, implementation and dissemination of results of the IASON Workshop II, that was organized in Batumi, Georgia, 30-31 October 2014, by GIS and RS Consulting Center GeoGraphic, in collaboration with UNIGE, UTCN, GEO and AUTH and in synergy with European Cross-Border Cooperation <a href="ILMM-BSE">ILMM-BSE</a> Project.

The Workshop II was organized in celebration of the international Black Sea Day of 31 October and was endorsed by the Black Sea Commission Permanent Secretariat and the Ministry of Environment and Natural Resources Protection of Georgia and its National Environmental Agency.



#### 1. PLANNING OF THE WORKSHOP

The *IASON* project funded by the European Union under its FP7 program, is responsible for organizing two workshops under WP3.

Within the *IASON* project, The GIS and RS Consulting Center 'GeoGraphic' has been assigned to organize the second regional workshop (covering the Black Sea Region) and to report on implementation of the Workshop II as Deliverable 3.4 of *IASON*.

# 1.1 Aim of the Workshop II

One of the *IASON's* main activities is to foster international collaboration and to provide capacity building in the following thematic nodes:

- EO applications in coastal monitoring,
- · EO applications in water and soil resources management,
- EO applications in mining and mineral exploration

The Black Sea Regional Workshop was devoted to Catchment Observations, Modelling and Management as its main themes and had a twofold objective.

In particular, the two day <u>IASON</u> Workshop II and Caravan Events in Georgia included the capacity building part on October 30 (Day 1), dealing with hydrological modelling, data dissemination and discovery tools for the Black Sea Catchment, as well as special policy session next day devoted to International Black Sea Day (BSD) of October 31 (Day 2), with participation and presentations of local, national and international stakeholders involved in various European projects (such as <u>IASON</u> and <u>ILMM-BSE</u>) and other projects in river basin and catchment management. The workshop targeted policy makers, researchers, and stakeholders from the region along with EU project representatives, helping local stakeholders being informed on current European trends in these domains.

The Black Sea Workshop and Caravan Events in Georgia of 30-31 October 2014 were collocated with EC FP7 IASON/EOPOWER Meeting in Batumi, October 29, 2014 and Cross Border Cooperation <a href="LIMM-BSE"><u>ILMM-BSE</u></a> Project Meeting in Georgia, November 01, 2014,

ηθεγν

and were organized in synergy between these two European regional research and close coordination between two Georgian partners of the projects, GeoGraphic (IASON) and Civitas Georgica (ILMM-BSE).

The workshop was promoted as the international Black Sea Day event in Georgia by the Black Sea Commission Permanent Secretariat (BSC PS) and the Ministry of Environment & Natural Resources Protection of Georgia, represented by the Commissioner (BSC Member) from Georgia, who also announced the address of the BSC PS Executive Director to the participants of the policy workshop on the Black Sea Day of 31 October (see Annexes I and II).

The first part of the workshop – capacity building (30 October, delivered by UNIGE) was devoted to capacity building along the thematic nodes through the use of standardized interfaces. The "Bringing GEOSS services into Practice" hands-on workshop taught attendees how to set up their own Spatial Data Infrastructure (SDI) and how to publish and share data and metadata through the Global Earth Observation System of Systems (GEOSS).

The second concluding part of the capacity building workshop (also 30<sup>th</sup> of October) on demonstration of enviroGRIDS tools started with the hands-on interactive ArcSWAT session (introduced by GeoGraphic) and continued with the live demonstration session of gSWAT hydrological modelling calibration with remote access to high performance computation resources (delivered by UTCN).

The second Black Sea Day Workshop (31 October) was devoted to plenary presentations promoting integrated catchment monitoring, modelling and governance principles, communicated by various project representatives, dealing with catchment monitoring and governance issues.

The meeting was targeting policy makers, researchers, and stakeholders from the region along with European and International experts that helped local stakeholders to be informed in the current European needs and trends in EO in the thematic nodes. Through this workshop, *IASON* project communicated the need to bring the scientific communities and programs closer to each other with regard to the three specific thematic nodes.

ηΘξΑΙ

Knowledge gained in the workshop will allow to better cope with the regional needs for EO applications not only in the three thematic nodes but also in a broader area so that all GEO Societal Benefit Areas can be addressed.

International experts *IASON* project members and invited speakers gave plenary talks, while the produced material is freely available through the *IASON* and ILMM-BSE websites.

# 1.2 Decisions Taken at Previous Meetings

## IASON kick off meeting, Brussels, Belgium, June 2013

During the IASON kick off meeting, the IASON consortium confirmed, that the 1<sup>st</sup> IASON Regional Workshop I (Mediterranean region) will be held at Rabat, Morocco in January of 2014 and 2<sup>nd</sup> IASON Regional Workshop II (Black Sea region) in Georgia. The local organizers (CRASTE-LF and GeoGraphic, respectively) were asked to prepare the initial plans for the workshops.

# IASON 2<sup>nd</sup> Consortium Meeting, Novi Sad, Serbia, September 2013

During the 2<sup>nd</sup> IASON consortium meeting, the consortium finalized the details regarding the Workshop I and the dates 30-31 January 2014 were set for the Workshop realization in Rabat. Similarly, it was decided to select Batumi, Georgia, as the venue for the Workshop II and to organize it around the international Black Sea Day celebration of 31 October 2014.

# IASON 1<sup>st</sup> Regional Workshop, Rabat, Morocco, January 2013

The African Regional Centre for Space Science and Technology (in French Language CRASTE-LF) organized the first regional workshop in the Mediterranean. Workshop I Report and Material is presented in the Deliverable 3.3 of *IASON*.

# IASON 3<sup>rd</sup> Consortium Meeting, Thessaloniki, Greece, May 2014

During the 3<sup>rd</sup> IASON consortium meeting, the consortium finalized the details regarding the Workshop II and the dates 30-31 October 2014 were set for the Workshop realization in Batumi, Georgia. It was also agreed to hold the Workshop in synergy with Black Sea Integrated Land-use Management Modelling of Black Sea

N€N

Estuaries (ILMM-BSE) Project (<a href="http://e-BlackSea.com">http://e-BlackSea.com</a>), being implemented with support of the European Union in the framework of the Joint Operational Programme 'Black Sea Basin 2007 – 2013' (<a href="http://www.blacksea-cbc.com">http://www.blacksea-cbc.com</a>). It was also decided that IASON consortium meeting would be proceeding on 29 October 2014 the workshops planned at 30-31 October 2014. GIS and RS Consulting Center 'GeoGraphic' has been requested to organize the second regional workshop in the Black Sea region and to present Workshop II Report and Material as this Deliverable 3.4 of IASON.

#### 2. ANNOUNCEMENT OF THE WORKSHOP II

The section below describes the publicity actions undertaken to maximize visibility of the workshop in Batumi. All *IASON* partners disseminated through their individual channels the workshop to academic and relevant stakeholders in the Black Sea region.

# 2.1 Workshop Website

A dedicated Workshop II website announcement has been created, available at <a href="http://www.iason-fp7.eu/index.php/en/events-eng/iason-workshop-2-georgia-eng">http://www.iason-fp7.eu/index.php/en/events-eng/iason-workshop-2-georgia-eng</a> with the registration link at <a href="http://goo.gl/MKIV7A">http://goo.gl/MKIV7A</a> and the detailed Workshop II Programme at <a href="http://www.iason-fp7.eu/images/documents/ws2">http://www.iason-fp7.eu/images/documents/ws2</a> batumi/IASON-Workshop-2-Georgia-PROGRAM-25.10.2014.pdf).

The websites contained information regarding (figures 1 and 2):

- Registration
- The Workshop Programme
- The Venue
- Travel and Accommodation

Electronic registration process assured that all requested data on all participants were collected and kept updated throughout entire event organisation. Local stakeholders, potentially interested in the event, had the possibility to apply for participation in response to the announcements distributed through regional channels (such as CENN)



and majority of participants, not directly invited by organisers, participated in the capacity building and policy discussion events through this participatory mechanism.

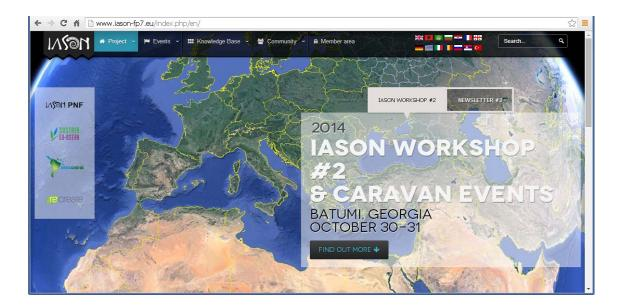


Figure 1 Website Workshop II announcement in the news section

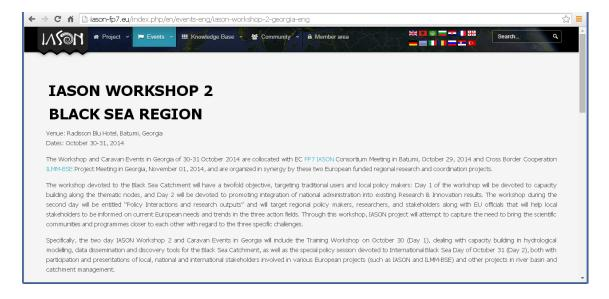


Figure 2 Dedicated Workshop II announcement page at the IASON website



Furthermore the workshop was announced at ILMM-BSE project website (figure 3).

Figure 3 Workshop announcement at ILMM-BSE website (http://e-BlackSea.com)

# 2.2 Official Programme and Flyer of the Workshop

A flyer of the workshop was integrated with the official programme. In addition to the project websites, announcement and programme/flyer were distributed via popular Caucasus Environmental NGO Network (<a href="http://www.cenn.org">http://www.cenn.org</a>) listserver (figure 4).



Figure 4 Workshop programme/flyer (left) and announcement via CENN (right)



# 2.3 Project Newsletter

Announcement of the workshop took place in the *IASON* 3<sup>rd</sup> Newsletter. Information regarding the workshop's objectives, program, location and agenda where included in IASON's e-Newsletter Issue 03 (figure 5).<sup>3</sup>

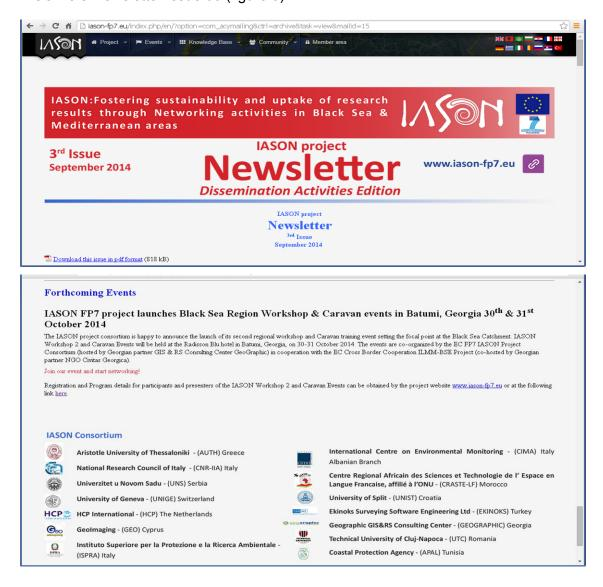


Figure 5 Announcement of the Workshop II in IASON's 3<sup>rd</sup> e-Newsletter

<sup>&</sup>lt;sup>3</sup> IASON and ILMM-BSE posters were displayed at the workshop venue. Electronic posters were rotating at the poster size electronic screens as well. Each workshop room wall display near room entrance indicated respective slides informing the participants on each session title.



# 2.4 Press conference & Media Coverage

Both workshop days were extensively covered through local media (see figure 6).



Figure 6 Screenshots of the workshop coverage through local TV channels

Informative press releases were issued for journalists. Two press conferences were organised on days 1 (capacity building) and day 2 of the workshop (policy discussion). Local television stations Adjara TV (governmental) and Channel 25 (independent), both

ηgγ

with national coverage in Georgia, broadcast announcements and thematic interviews with several workshop participants, including the interviews with the Black Sea Commission Representative from Georgia (she was special guest at Channel 25 news studio on , 29<sup>th</sup> of October, a day prior to the workshops), Coordinators of IASON and ILMM-BSE Projects, representatives of co-organizers, GeoGraphic and Civitas Georgica, as well as several other partners and participants of the Workshop.

Web links to video coverage by local television are provided below:

http://www.ajaratv.ge/ge/index.php?page=shownews&id=63810

http://www.ajaratv.ge/ge/index.php?page=shownews&id=63831

http://www.ajaratv.ge/ge/index.php?page=shownews&id=63848

http://www.tv25.ge/?page=news&news\_id=14189

http://www.tv25.ge/?page=news&news\_id=14182

http://www.tv25.ge/?page=news&news\_id=14207

#### 3. IMPLEMENTATION OF THE WORKSHOP

#### 3.1 Participants

BSD Workshops (including practical training on GEOSS services) took place on 30-31 October 2014 as it was planned. In total 64 participants attended, majority both days of workshops (52 participants registered at the capacity building part and 60 participants at the plenary discussion part). A detailed list of participants is presented in Annex III.

#### 3.2 Workshop Program

Since the workshop had twofold objectives, it was therefore split in two different parts.

#### 3.2.1 Practical Workshops

The "Bringing GEOSS services into Practice" hands-on workshop taught attendees how to set up their own SDI and how to publish and share data and metadata through the Global Earth Observation System of Systems (GEOSS). The training on

η**Θ**ξΝ

enviroGRIDS tools was presented and explained the possibility of processing remotely, with a laptop, large amount of geospatial data. The user had remote access to high performance computation resources and spatial data models by web applications.

#### **DAY 1 - 30 October 2014**

Theme: Capacity Building in Earth Observations (EO) and Environmental Applications

**Duration:** all day

Skills required: basic GIS knowledge

Participants: about 50 participants (including partners), each with own laptop (\*)

**Description:** training workshop was composed of two interrelated parts.

First part of the workshop with the course entitled 'Bringing GEOSS services into practice' (materials were distributed as virtual machine packs) aimed at explaining to participants how to install, configure and deploy a set of open source software to publish and share data and metadata through the Global Earth Observation System of Systems (GEOSS). GEOSS has been created as an international voluntary effort that connects geospatial and Earth Observation and information infrastructures, acting as a gateway between producers of environmental data and end users. The aim of GEOSS is to enhance the relevance of Earth observations and to offer public access to comprehensive, near-real time data, information and analyses of the environment.

In second part of training, after hands-on introductory session into hydrological modelling (ArcSWAT session using virtual machine packs), introduced participants how to access high performance computation (HPC) infrastructures available at the Black Sea Catchment-Observation System (BSC-OS by enviroGRIDS project) and providing hydrological model calibration and execution capacity, other web applications.

**Pre-requisites** (\*): participants were required to bring their own laptops with free Virtual Box software (www.virtualbox.org), downloaded & installed prior to the workshop. This allowed use of virtual machine preloaded with all needed GIS software, data, tutorials and presentations. All virtual machine files were fully distributed prior to workshop. Operating system & specifications: Windows or MacOS or Linux; memory (RAM) minimum 4 GB; disk space minimum 30 GB.



**Part 1,** concepts on GEOSS & SDI delivered by University of Geneva, Switzerland (Yaniss Guigoz, Pierre Lacroix)

09:00-09:30	Registration
09:30-11:00	Part 1: 'Bringing GEOSS services into practice'
	Introduction: Concepts on Spatial Data Infrastructures (SDI)
03.	How to store geospatial data? (PostGIS and flat rasters)
1 1	How to publish geospatial data? (GeoServer; Web services)

11:00-11:15 | Coffee Break

11:30-13:00	Part 1: 'Bringing GEOSS services into practice' (continued)
	How to document and search geospatial data? (GeoNetwork, metadata)
0 75	How to process geospatial data? (PyWPS, WPS)
	How to view geospatial data? (WMS, OpenLayers, QGIS, Google Earth)

13:00-14:00	Lunch			

14:00-15:30	Part 1: 'Bringing GEOSS services into practice' (continued)	
	How to download geospatial data? WFS, WCS, QGIS	
	How to analyze geospatial data? (consuming local/remote WPS with QGIS)	
	How to share geospatial data? (registration; Discovery and Access Broker)	

15:30-16:00
-------------

16:00-18:00	Part 2: Hydrological modelling & Black Sea Catchment Observation System
A .	Introduction in hydrological modelling & hands-on demonstration (arcSWAT)
	Model application, calibration, execution over HPC infrastructure (gSWAT)

**Part 2**, BSC-OS modelling tools delivered by Technical University of Cluj-Napoca, Romania (Dorian Gorgan, Teodor Stefanut) & GeoGraphic, Georgia (Mamuka Gvilava)



To diversify the capacity building session and to accommodate time logistics of the invited speakers, two keynote presentations by prominent scientists and policy makers of the Black Sea region were delivered during the training day (latter one during the Black Sea Day reception organised for participants by local hosts):

Presentation with two videos. Starting with compelling evidence of climate change (global average temperature and sea level rise, northern hemisphere snow cover), hazard & vulnerability to CC, increased occurrence & victims of	11:15-11:30	EO and disaster management	O. Altan, 1stVP <u>ISPRS</u> , EKINOKS, TR
I natural disasters opportunities for E() X, RS, http://www.un_spider.org.portal		change (global average temperature snow cover), hazard & vulnerability	e and sea level rise, northern hemisphere

	19:30-19:45	Black Sea research challenges	A. Kıdeyş, IASON Board, <u>IMS</u> , TR	
		About IMS/METU. Black Sea environmental challenges: habitat destruction,		
	V	unsustainable fishing, eutrophication, invasive species, pollution, marine litter,		
		global warming. Black Sea Environmental Programme. Legal and institutional		
		framework (Convention/Black Sea C	commission). Need for wider engagement.	

# 3.2.2 Black Sea Catchment Observations, Modelling, Management Workshop

The second day (31 October) was devoted to international Black Sea Day and was concerned with promoting integration of national and international initiatives in the Black Sea catchment observations, modelling and management. It was targeted to policy makers, researchers, and stakeholders from the region along with European and International experts that helped local stakeholders to be informed in the current European needs and trends in EO in the thematic nodes, such as the coastal monitoring and water and land resources management.

Workshop has been completed without major changes in the program. The first half of the workshop was facilitated by IASON and the second half by ILMM-BSE Project Coordinators. As the Workshop was held in celebration of the international Black Sea Day of October 31, after the official opening speech by the Rector of the Batumi Shota Rustaveli State University the participants were addressed by the Black Sea Commission Member of Georgia Mrs. Nino Tskhadadze, after delivering the official address of the BSC-PS Executive Director Prof. Dr. Halil Ibrahim Sur, Istanbul, Turkey.



#### DAY 2 - 31 October 2014 - INTERNATIONAL BLACK SEA DAY

# 09:30-11:00 | Black Sea Day - Plenary Session

Opening addresses by the Rector of the Batumi State University; on behalf of the Black Sea Commission Permanent Secretariat Executive Director; and the Ministry of Environment and Natural Resources Protection of Georgia.

EO thematic pillars of **IASON** project

P. Patias, IASON Coordinator, GR



IASON project: objectives, partners, countries, meetings, timeline, deliverables (planned, prepared), Med/BS stakeholders/activities PNF & its analysis, EO capacity building, global partner projects.

CBC ILMM-BSE project & research

S. Enilova, BG & F. Konukcu, TR



ILMM-BSE project: objectives, partners & beneficiaries, countries, meetings, timeline, deliverables (planned, prepared), activities and target groups, joint research activities and preliminary results.

enviroGRIDS and BSC-OS

D. Gorgan, IASON, UTCN, RO



'enviroGRIDS Black Sea Catchment Observation System portal' (BSC-OS): Specific objectives & motivation, uptaking its HPC applications, tools & platforms (gSWAT, BASHYT, GreenLand).

EO toolkit & business opportunities

M. Noort, IASON & EOPower, NL



'EO toolkits & business opportunities': EO market size, marketing needs, EO costs/benefits step-by-step guidance, EO contribution into green economy, application examples, EO marketing tools.

Marine Climate Remote Sensing

N. Meskhidze, NCSU, US



'Sea spray aerosol and climate assessments: model results and remotely sensed data': aerosols, radiative forcing uncertainty, sea spray organic emissions, effect on clouds/climate, RS vs. Model.

11:00-11:30	Black Sea Day - Press Conference
11:00-11:30	Coffee break



11:30-14:00	Black Sea	a Day - Plenary Session (Co	ntinued)			
	CBC Black	k Sea REPAIR project	A. Margebadze, ABC Group, GE			
		protection from agricultural p	Black Sea river basins environmental colluters' (REPAIR): project objectives, es, river basins covered, action plans.			
	CBC HOT	BLACK SEA project	M. Devidze, Partner FCE, GE			
		ecosystem' (HOT Black Sea	ement & saving the living Black Sea a): objectives, partners and countries, ack Sea algal blooms & eutrophication.			
	MIS ETC	171 (Spatial) project	V. Vassilev, <u>RESAC</u> , BG			
		reference land cover datase	data in the elaboration of trans-border ets for the Danube Countries': BG-RO er INSPIRE, stakeholder feedback.			
	USAID <u>INI</u>	RMW project	M. Shotadze, GLOWS, GE			
		management – INRMW-Ge	I approach for integrated watershed orgia': objectives, watershed planning, actions & projects, ecoclubs, lessons.			
	Flood prev	<u>vention</u> project in Georgia	I. Tsiklauri, AF/UNDP, GE			
		practices to protect vulneral	nt flood and flash flood management ble communities of Georgia': objective early warning, progress with outputs.			
	EEA ENPI	-SEIS in Georgia	T. Bakuradze, on behalf of NFP, GE			
		climate, biodiversity), envir	on, priority themes (water, waste, air & conmental data identified in Georgia, cors, key agencies, statistical reporting.			
	Uptaking [	PEGASO project results	M. Gvilava, IASON, GeoGraphic, GE			
	1	'Uptaking FP7 PEGASO outputs: ICZM stock-taking survey tool': ICZM stock-take background, protocol, audit themes & questions, results mapping, LimeSurvey based data entry tool, live demo.				
	Workshop	summary and closure	P. Patias, IASON Coordinator, GR			
14:00-15:00	Lunch and	l adjourn (IASON)				



#### DAY 2 - 31 October 2014 - INTERNATIONAL BLACK SEA DAY

#### 15:00-16:45

#### Black Sea Day - Plenary Session - ILMM-BSE Workshop

Addresses by Civitas Georgica (G. Meskhidze, GE) and BRTA (S. Enilova, BG)

Presentation of BRTA (ILMM-BSE Applicant)

S. Enilova, BRTA, BG



'Burgas Regional Tourist Association, Bulgaria, presentation': about country of Bulgaria, its south-eastern part and city of Burgas, Black Sea coast, cultural & natural heritage of Thrace, BRTA activities and projects.

Research case: land use model of Meriç-Ergene Basin

F. Konukcu, NKU, TR



Comprehensive about Thrace Region, Tekirdağ, Namik Kemal University. Ergene river basin: basic characteristics, key environmental problems in the basin, work already done & to be done under the ILMM-BSE project.

Research case: Ropotamo and Veleka River Basins

H. Yemendzhiev, BSU, BG



About Burgas Asen Zlatarov University. Environmental setting of rivers Ropotamo & Veleka, review of available data, GIS development, estuary assessments (land use parameters, nutrient gradients, flood vulnerability).

Research case: Modelling River Catchments of Guria

M. Gvilava, <u>Civitas</u>, GE



Research progress to date, training series and grassroots actions, data & tools for modelling rivers of Guria Region, enviroGRIDS & PEGASO tools tested for ILMM-BSE case & way forward. EIA/SEA/PP in the BS region.

Polish Flood Early Warning Project in Georgia

T. Tsamalashvili, Civitas, GE



'Anti-flood early warning and prevention systems in Georgia: special focus on Kabali and Duruji rivers': objectives, basin characteristics, hydro gauge installation, student training, LULC, Mike modelling, early warning system.

16:45-17:00

Coffee break

# 17:00-18:00

#### Black Sea Day - Plenary Session - ILMM-BSE Workshop (Continued)

ILMM-BSE WebGIS Demo Session

R. Akgöz, InfoMab, TR



ILMM-BSE webpage & webGIS portal explained through screenshots and live demo, interactive layer controls and tools (such as CORINE land use change maps, charts, statistics), soil loss modelling, planned applications.

Workshop summary and closure

F. Konukcu, TR and S. Enilova, BG



# 3.3 Photos, Presentations, and Recordings

Per Project Grant Agreement, Workshop Material must be public, used as informative material. Presentations of the event and relevant multimedia can be downloaded from the *IASON* Knowledge Base Repository at the dedicated section of the workshop.



Opening GEO/GEOSS training session



Facilitators from UNIGE



Venue and training audience



Training participants in action



UTCN capacity building team at work



Selfie at HPC hydrology modelling session



In memory of Professor Laurence Mee (http://www.sams.ac.uk/laurence-mee)



Launching the Black Sea Day Workshop



Opening addresses



Opening session packed with audience



BSC PS ExDi & BSC Member addresses



**IASON** Coordinator







Workshop as reflected in venue mirrors



**ILMM-BSE Project Coordinator** 



**ILMM-BSE Joint Research Coordinator** 



Presenting enviroGRIDS HPC tools



EO marketing and business opportunities







Aerosols – yet another land-sea challenge

Black Sea Day Workshop in TV & Media







**HOT Black Sea** 



Concluding remarks by Civitas Georgica



... and by GeoGraphic





Workshop group photo on international Black Sea Day of 31 October 2014

Figure 7 Workshop photos

#### 4. CONCLUSIONS

IASON workshop II organized in Batumi, Georgia on 30-31 October 2014 was a success with an important participation of experts from 14 countries (with 5 Black Sea countries including Georgia, latter constituting 50% of participants). These were:

- IASON partners
- ILMM-BSE partners and beneficiaries
- EU & other regional projects concerned with catchment observations & management
- Authorities and scientists/experts from Georgia and other Black Sea region countries
- Public and NGO representatives

Important outcome of the meeting is the capacity building and opportunity delivered by IASON and obtained by partner projects such as ILMM-BSE, establishment of person-to-person links and networking between institutions represented at the meeting. Particularly high level of satisfaction was expressed to the acquaintance with advanced GEO/GEOSS knowledge among participants; opportunity to exchange knowledge and experience on hydrological modelling tools, with particular satisfaction regarding the

ηΘξΑΙ

high power computing resource access opportunities. European experts were satisfied as well with the better understanding of ongoing projects and initiatives in the Black Sea region. It also needs to be noted that direct personal contacts strongly support the knowledge sharing and experience distribution in the application of modern Earth Observations tools and instruments in support of environmental governance.

#### 5. ACKNOWLEDGEMENTS

Organising these workshops in Georgia would not have been possible without close cooperation, delicate cost sharing and intense synergy between the two European projects IASON and ILMM-BSE. Support of the Coordinators and the Management of these two projects are therefore thankfully acknowledged. IASON project, through Geolmaging partner covered all venue related costs as well as meals for all the participants on 30<sup>th</sup> of October and in the first half of the 31<sup>st</sup> October workshop, while ILMM-BSE project through Civitas Georgica partner covered costs of venue on second half of the 31<sup>st</sup> of October, as well as the costs of receptions on 30<sup>th</sup> of October (icebreaker) and 31<sup>st</sup> of October (Black Sea Day reception).

All IASON and ILMM-BSE partners as well as all invited other project representatives (for which latter are gratefully acknowledged!) covered their own travel and hotel costs. Civitas Georgica through ILMM-BSE budget generously supported participation (travel and hotel accommodation) for all Georgian stakeholders invited to Batumi to participate in the capacity building and plenary workshops (10 participants), as well as covered all the local logistics (including bus and minivan service costs).

University of Novi Sad (IASON) and Namik Kemal University (ILMM-BSE) Partners are sincerely thanked for administering webpage announcements.

Special thanks go to UNIGE, UTCN and GeoGraphic partners of IASON for providing content, material and facilitation for the capacity building workshop on 30<sup>th</sup> of October.



#### ANNEX I – ADDRESS OF BSC PS



Distinguished colleagues and friends, dear participants of IASON and ILMM-BSE Black Sea Day Workshops,

In my capacity of Executive Director of the Black Sea Commission' Permanent Secretariat, let me thank you for joining the Black Sea celebrations in Georgia, in this wonderful city of Batumi! I do regret that I cannot join you today and wish you a successful meeting!

I would like to mention that the Black Sea Day is one of the most outstanding and important events of the Black Sea Commission recalling us the day then the first Strategic Action Plan for the Rehabilitation and Protection of the Black Sea was signed by all riparian countries of the Black Sea on the 31<sup>st</sup> of October back in 1996 in Istanbul. It continues to be our good tradition every year and let me extend the warmest congratulations to each and every one of us, to every person dealing with the preservation of the Black Sea, our precious common heritage.

By means of having such events in different coastal regions of the Black Sea we try to attract the attention of scientists, politicians, decision-makers and just a wider public to our day-by-day activities related to the protection of the Black Sea. I hope your meeting will bring us to some new solutions and help to better coordinate our efforts in the future.

I would like to thank my Georgian colleagues for organizing this event and mark their continuous dedication and efforts to improve the environment of the Black Sea and support of our activities.

Thank you very much for your kind attention and once again, heartily congratulations to all of us!

Prof. Dr. Halil Ibrahim Sur, Executive Director

The Black Sea Commission Permanent Secretariat



#### ANNEX II - ADDRESS OF BSC MEMBER FROM GEORGIA



# Ladies and Gentlemen, distinguished guests,

Welcome to Batumi and 18<sup>th</sup> celebration of international Black Sea Day. Cooperation which started between Black Sea countries by signing the Bucharest Convention and Odessa Declaration deepened on 31<sup>st</sup> of October 1996, when first Black Sea Strategic Action Plan was endorsed. International Black Sea Day commemorates this date.

All six coastal states celebrate this day to raise public awareness for the protection of Black Sea environment and ongoing cooperation. We are indeed pleased and humbled to be greeted by the Black Sea Commission Permanent Secretariat Executive Director on this memorable event here in Batumi.

The Convention on the Protection of the Black Sea Against Pollution is the first International Environmental Agreement which Georgia signed as an independent country. Therefore the Convention and its following policy documents like the Black Sea Strategic Action Plan remain very important for Georgia. Several environmental specialists and other stakeholders gained first experience in negotiations of international agreements. We would like to underline in this regard the important role of the international community, GEF, UN organizations, EU and other key supporters in the development of this process. Many thanks to them.

Because of the economic and political crisis of that time, Georgia was unable to implement provisions of the Convention. From that time, Georgia attempts to develop stronger legal frameworks. As part of the environmental policy reform process, the legal framework on the environment and some other Black Sea relevant laws have been developed or updated. Black Sea issues were included in a separate chapter of the new National Environmental Action Plan. This chapter is based on priorities and findings of the Regional BS SAP.

The beautiful city of Batumi is an example of the outputs of this regional policy on environmental protection of the resources of the Black Sea. Quite recently, in 2012, a new system of sewage and water supply was completed in this city. Certainly the



Government of Georgia is committed in recognizing environmental protection as one of the top priorities and is thriving to achieve much more for the protection of the Black Sea and its coastal zones.

This year, the international Black Sea Day celebration here in Georgia is organized in collaboration and in synergy with two European projects with quite different sources of funding - IASON - a so called 'uptake' type project supported by the European research 7th Framework Program (FP7) – that is aiming at building capacity on Earth Observation in the Black Sea and Mediterranean basins and catchments. IASON present its main results in relationship with international agreements on data sharing such as GEO/GEOSS at a global level, and INSPIRE at the European level. Some of the 'uptake' projects IASON is trying to peruse in the Black Sea regional are FP7 enviroGRIDS and PEGASO. Until 2014 among the six Black Sea countries, only Georgia and Bulgaria still were not members of Group on Earth Observations – GEO. It is indeed great pleasure to report, that thanks to efforts of enviroGRIDS and its continuation momentum under IASON Georgia accomplish these tasks and joined GEO as 90th of its member. It is also noteworthy that at least two countries in the Black Sea and Caucasus Region were indeed encouraged to take this step and at forthcoming GEO Plenary Armenia and Bulgaria are expected to be welcomed as member of this global network.

Another European project sponsoring this collaborative celebration of the Black Sea Day in Georgia is ILMM-BSE – and initiative to apply reach toolsets of land use modelling in the catchments draining to estuaries and marine waters of the Black Sea. It is also noteworthy that Cross-Border Cooperation Program for the Black Sea is administered by Romania – the European country adjoining the Black Sea. It is not surprising to expect that this project will try to deliver more at the regional and the local grassroots level.

These Projects are indeed relevant instruments for strengthening the application and implementation of European instruments such as the Water Framework Directive, while helping the dissemination of good environmental and policy practice eastward. This is

η**Θ**ξΝ

particularly important for Georgian environmental governance agenda in the context of the Association Agreements, established with the 28 Countries of the European Union.

A key lesson that we learned from our Regional and European cooperation for the protection of the Black Sea is that the network is stronger than its individual parts. Cooperation between countries, sharing the problems and best practices for their solving is a way how coastal states should act. We have difficult problems to face, and we will get through them if we face them together. Thank you.

Nino Tskhadadze

The Black Sea Commission Member from Georgia

Ministry of Environment and Natural Resources Protection of Georgia



# ANNEX III - PARTICIPANT LIST

No	Surname	Name	Country	Organisation	Project	E-mail	30 Oct	31 Oct
1	Antic	Boris	Serbia	University of Novi Sad	IASON	antic@uns.ac.rs	1	1
2	Altan	Mehmet Orhan	Turkey	EKINOKS Surveying Software Engineering Ltd.	IASON	oaltan@itu.edu.tr	1	0
3	Gucin	Merve	Turkey	EKINOKS Surveying Software Engineering Ltd.	IASON	merve.gucin@gmail.com	1	1
4	Noort	Mark	Netherlands	HCP international	IASON	m.noort@hcpinternational.com	1	1
5	Guigoz	Yaniss	Switzerland	University of Geneva & UNEP/GRID-Geneva	IASON	yaniss.guigoz@unepgrid.ch	1	1
6	Lacroix	Pierre	Switzerland	University of Geneva	IASON	pierre.lacroix@unige.ch	1	1
7	Georgiadis	Charalampos	Greece	AUTH	IASON	harrisg@civil.auth.gr	1	1
8	Patias	Petros	Greece	AUTH	IASON	patias@auth.gr	1	1
9	Kideys	Ahmet	Turkey	Middle East Technical University	IASON	kideys@gmail.com	1	0
10	Knezic	Snjezana	Croatia	University of Split	IASON	knezic@gradst.hr	1	1
11	Bonora	Nico	Italy	ISPRA	IASON	nico.bonora@isprambiente.it	1	1



No	Surname	Name	Country	Organisation	Project	E-mail	30 Oct	31 Oct
12	Mazzetti	Paolo	Italy	CNR-IIA	IASON	paolo.mazzetti@cnr.it	1	0
13	Smagas	Konstantinos	Cyprus	Geolmaging Ltd	IASON	kostas@geoimaging.com.cy	1	1
14	Touzani	Abderrahmane	Morocco	CRASTE-LF	IASON	touzani@emi.ac.ma	1	1
15	Emran	Anas	Morocco	CRASTE-LF & Scientific Institute	IASON	emrananas@yahoo.fr	1	1
16	Gorgan	Dorian	Romania	Technical University of Cluj-Napoca	IASON	dorian.gorgan@cs.utcluj.ro	1	1
17	Stefanut	Teodor	Romania	Technical University of Cluj-Napoca	IASON	teodor.stefanut@cs.utcluj.ro	1	1
18	Massabo	Marco	Italy	CIMA Foundation	IASON	marco.massabo@cimafoundation.org	1	1
19	Gvilava	Mamuka	Georgia	GIS and RS Consulting Center GeoGraphic	IASON ILMM-BSE	mgvilava@geographic.ge	1	1
20	Meskhidze	Giorgi	Georgia	Civitas Georgica	ILMM-BSE	gmeskhidze@civitas.ge	1	1
21	Sener	Mehmet	Turkey	Namik Kemal University	ILMM-BSE	msener@nku.edu.tr	1	1
22	Altürk	Bahadir	Turkey	Namık Kemal University	ILMM-BSE	balturk@nku.edu.tr	1	1
23	Nenov	Valentin	Bulgaria	BSU	ILMM-BSE	vnenov@btu.bg	1	1



No	Surname	Name	Country	Organisation	Project	E-mail	30 Oct	31 Oct
24	Konukcu	Fatih	TURKEY	Namik Kemal University	ILMM-BSE	fkonukcu@nku.edu.tr	1	1
25	Albut	Selçuk	TURKEY	Namik Kemal University	ILMM-BSE	salbut@nku.edu.tr	1	1
26	Oren	Ali Sirri	Turkey	Orens Group	ILMM-BSE	alisirri.oren@orensgroup.com	1	1
27	Yemendzhiev	Hyusein	Bulgaria	Burgas University	ILMM-BSE	h_bio@yahoo.com	1	1
28	Akgöz	Reşat	Turkey	InfoMab Geographical Information Technology	ILMM-BSE	resatakgoz@infomab.com.tr	1	1
29	Sabancilar	Okan	Turkey	infomab Geographical Information Technology	ILMM-BSE	osabancilar@infomab.com.tr	1	1
30	Enilova	Sonya	Bulgaria	BRTA	ILMM-BSE	brta@abv.bg	1	1
31	Semerdzhieva	Fani	Bulgaria	BRTA	ILMM-BSE	znam@mail.bg	1	1
32	Gigineishvili	Amiran	Georgia	Georgian Rural Council	ILMM-BSE	amiran@lic.org.ge	1	1
33	Gogichaishvili	Davit	Georgia	LIC	ILMM-BSE	davit@lic.org.ge	1	1
34	Vassilev	Vassil	Bulgaria	Remote Sensing Application Center - ReSAC	MIS ETC 171	vassil.vassilev@resac-bg.org	1	1
35	Devidze	Manana	Georgia	Foundation Caucasus Environment	Black Sea HOT	mdevidze@caucasus.net	1	1



No	Surname	Name	Country	Organisation	Project	E-mail	30 Oct	31 Oct
36	Pirosmanashvili	Marine	Georgia	Foundation Caucasus Environment	Black Sea HOT	pirmariami@gmail.com	1	1
37	Margebadze	Ana	Georgia	Agro-Business Consulting	CBC REPAIR	abc@abcgroup.ge	0	1
38	Glonti	Lia	Georgia	Administration of state Representative-Governor in Guria Region	BSB JOP 2007-2013	likaglonti@yahoo.com	0	1
39	Khurtsidze	Malkhaz	Georgia	GIS and RS consulting Center GeoGraphic		mamuka@geographic.ge	0	1
40	Bakurdze	Tamar	Georgia	GIS and RS consulting Center GeoGraphic	SEIS	tbakuradze@geographic.ge	0	1
41	Meskhidze	Nicholas	USA	North Carolina State University	Aerosols at coastal regions	nmeskhidze@ncsu.edu	1	1
42	Tsiklauri	Ivane	Georgia	AF/UNDP Flood Prevention Project	UNDP Flood Prevention	ivatsiklauri@yahoo.com	1	1
43	Shotaze	Mariam	Georgia	USAID/GLOWS program	USAID/INRMW	mshotadze@globalwaters.net	1	1
44	Barnovi	Eliso	Georgia	USAID/GLOWS program	USAID/INRMW	ebarnovi@globalwaters.net	0	1
45	Tsamalashvili	Tamar	Georgia	Civitas Georgica		ts.tamo@gmail.com	1	1
46	Matchutadze	Izolda	Georgia	Batumi Shota Rustaveli University		izo.muho@gmx.net	1	1
47	Arabidze	Marina	Georgia	National Environmental Agency		m.arabidze@yahoo.com	0	1



No	Surname	Name	Country	Organisation	Project	E-mail	30 Oct	31 Oct
48	Kordzakhia	George	Georgia	National Environmental Agency		giakordzakhia@gmail.com	1	1
49	Arobelidze	Natia	Georgia	WWF Caucasus PO		narobelidze@wwfcaucasus.org	1	1
50	Shvelidze	Davit	Georgia	CDA-Georgia		shvela123@gmail.com	1	1
51	Shainidze	Gogita	Georgia	Batumi Shota Rustaveli State University		shainidze.g@gmail.com	1	1
52	Diasamidze	Inga	Georgia	Batumi Shota Rustaveli State University		inga_diasamidze@yahoo.com	1	1
53	Tskhadadze	Nino	Georgia	Ministry of Environment and Natural Resources Protection of Georgia		ninotskhadadze@yahoo.com	0	1
54	Metreveli	Beka	Georgia				1	1
55	Khakhiashvili	Givi	Georgia	Thermarsenal		khakhiashvili@yahoo.com	1	1
56	Zedginidze	Giorgi	Georgia	National Environmental Agency		giozed1988@gmail.com	1	1
57	Başaran	Halil	Turkey	Hayrabolu Municipality	ILMM-BSE		1	0
58	Goradze	Rezo	Georgia	Fisheries and Black Sea Monitoring Centre, Batumi		rezo_goradze@yahoo.com	0	1
59	Kadjaia	Demetre	Georgia	Batumi Shota Rustaveli State University		dqajaia@bk.ru	1	1



No	Surname	Name	Country	Organisation	Project	E-mail	30 Oct	31 Oct
60	Bolkvadze	Gia	Georgia	Batumi Shota Rustaveli State University		giabatumi@yahoo.com	0	1
61	Makharadze	Kristine	Georgia	Batumi Shota Rustaveli State University		Qristine0707@gmail.com	1	1
62	Baramidze	Irine	Georgia	National Environmental Agency		Irine.Baramidze@gamil.com	0	1
63	Khalvashi	Meri	Georgia	National Environmental Agency, Black Sea Monitoring Centre, Batumi			0	1
64	Bolkvadze	Aslan	Georgia	Batumi Shota Rustaveli State University		bolkvadzeaslan@mail.ru	0	1
						TOTAL	52	60